

## **GENERAL CONSTRUCTION NOTES:**

- ALL CONSTRUCTION TO CONFORM TO B.C.A AND AUSTRALIAN STANDARDS AND IN ACCORDANCE WITH RELEVANT SERVICES AND AUTHORITY REGULATIONS
- ALL DIMENSIONS ARE TO BE CONFIRMED BY BUILDER ON SITE. REFERENCE TO WRITTEN DIMENSIONS TO BE TAKEN IN PREFERENCE TO SCALED.
- ALL SEWER AND STORMWATER DRAINAGE
- IS TO BE IN STRICT ACCORDANCE WITH THE REQUIREMENTS OF THE LOCAL COUNCIL.
  SUITABLE SITE AREA DRAINAGE IS TO BE CARRIED OUT BY THE BUILDER TO ENSURE THAT STORMWATER DOES NOT POND AGAINST ANY WALLS OF THE DWELLING.
- CONTRACTOR SHALL PROVIDE ALL NECESSARY FLASHINGS, CAPPINGS AND OTHER ITEMS REQUIRED TO MAKE THE ROOF WATERTIGHT AND COMPLETE.
- REFER TO ENGINEERS DESIGN, DOCUMENTATION AND CALCULATIONS FOR DETAILS ON ALL STRUCTURAL COMPONENTS.
- ALL TIMBER FRAMING SHALL BE IN ACCORDANCE WITH AS 1684.2010 (RESIDENTIAL TIMBER FRAMED CONSTRUCTION)
- ALL ELECTRICAL WORK (INC. WIRINGS & INSTALLATIONS) CARRIED OUT, TO BE IN ACCORDANCE WITH AS 3000.

## SITE NOTES

- BUILDER TO VERIFY THE LOCATION OF ALL SERVICES PRIOR TO CONSTRUCTION DO NOT SCALE DIMENSIONS OFF PLAN.
- FIGURED DIMENSIONS TO BE USED AT ALL TIMES.

# PLUMBING NOTES

- 11. DISCHARGE ROOF WATER DRAINAGE TO STORMWATER CONNECTION POINT AS PER COUNCIL'S REQUIREMENT.
- ROOFING CONTRACTOR AND PLUMBER TO ENSURE THAT THE NUMBER OF DOWNPIPES SHOWN ON PLAN IS ADEQUATE AND LOCATED IN THE OPTIMUM POSITIONS.

**LEGEND** EXISTING POOL COMPLIANT FENCE 1.2M HIGH

GROUND LEVELS SHOWN ARE APPROXIMATE, BUILDER IS TO CHECK ALL LEVELS

AND POSITION ONSITE WITH OWNER BEFORE COMMENCING WORK.

SITE PLAN 1:200



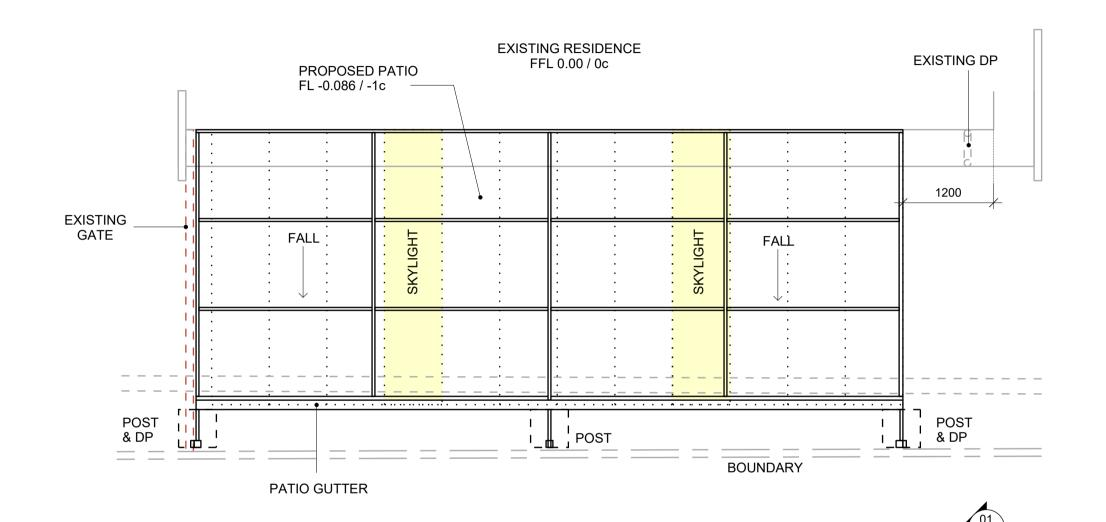
ISSUED FOR COUNCIL APPROVAL

FL -0.086 / -1c

PROPOSED PATIO SHOWN HATCHED

WANNEROOPATIOS.COM.AU TEL.: 08 9302 1965

ADDRESS	DRAWN	DATE	SCALE	
LOT 273 (#15) OAKOVER ST, EAST FREMANTLE TOWN OF EAST FREMANTLE	MT	FEB 2024	AS NOTED @ A3	
	CHECKED	DATE	ISSUE	
PROPOSAL	-	-	-	
PROPOSED PATIO	JOB NO.	DRAWING NO.		REV.
SITE PLAN	43489	A01		V1



## GENERAL CONSTRUCTION NOTES:

- ALL CONSTRUCTION TO CONFORM TO B.C.A AND AUSTRALIAN STANDARDS AND IN ACCORDANCE WITH RELEVANT SERVICES AND AUTHORITY REGULATIONS
- ALL DIMENSIONS ARE TO BE CONFIRMED BY BUILDER ON SITE. REFERENCE TO WRITTEN DIMENSIONS TO BE TAKEN IN PREFERENCE TO SCALED.
- TO SCALED.

  ALL SEWER AND STORMWATER DRAINAGE
  IS TO BE IN STRICT ACCORDANCE WITH THE
  REQUIREMENTS OF THE LOCAL COUNCIL.

  SUITABLE SITE AREA DRAINAGE IS TO BE CARRIED
  OUT BY THE BUILDER TO ENSURE THAT
  STORMWATER DOES NOT POND AGAINST ANY
  WALLS OF THE DWELLING. WALLS OF THE DWELLING.
- CONTRACTOR SHALL PROVIDE ALL NECESSARY FLASHINGS, CAPPINGS AND OTHER ITEMS REQUIRED TO MAKE THE ROOF WATERTIGHT
- REFER TO ENGINEERS DESIGN, DOCUMENTATION AND CALCULATIONS FOR DETAILS ON ALL STRUCTURAL COMPONENTS.
- ALL TIMBER FRAMING SHALL BE IN ACCORDANCE WITH AS 1684.2010 (RESIDENTIAL TIMBER FRAMED CONSTRUCTION)
- ALL ELECTRICAL WORK (INC. WIRINGS & INSTALLATIONS) CARRIED OUT, TO BE IN ACCORDANCE WITH AS 3000.

## SITE NOTES

- BUILDER TO VERIFY THE LOCATION OF ALL SERVICES PRIOR TO CONSTRUCTION DO NOT SCALE DIMENSIONS OFF PLAN.
- FIGURED DIMENSIONS TO BE USED AT ALL TIMES.

# PLUMBING NOTES

- 11. DISCHARGE ROOF WATER DRAINAGE TO STORMWATER CONNECTION POINT AS PER COUNCIL'S REQUIREMENT.
- ROOFING CONTRACTOR AND PLUMBER TO ENSURE THAT THE NUMBER OF DOWNPIPES SHOWN ON PLAN IS ADEQUATE AND LOCATED IN THE OPTIMUM POSITIONS.

PROPOSED STEEL FRAMED FLAT PATIO WITH COLORBOND ROOF SHEETING

ALL CONC FOOTINGS & STRUCTURAL **ELEMENTS TO ENG DESIGN & SPECIFICATIONS** 

GROUND LEVELS SHOWN ARE APPROXIMATE, BUILDER IS TO CHECK ALL LEVELS AND POSITION ONSITE WITH OWNER BEFORE COMMENCING WORK.

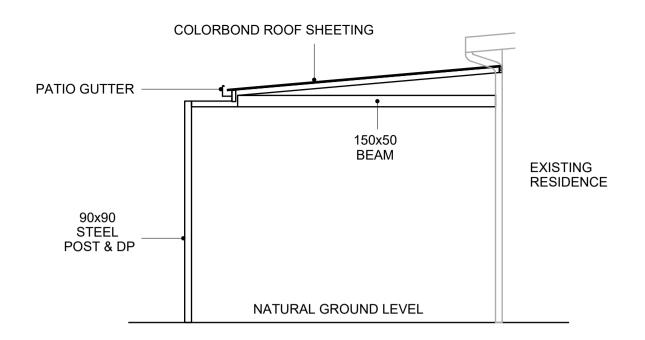


ISSUED FOR COUNCIL APPROVAL



WANNEROOPATIOS.COM.AU	
TEL: 08 9302 1965	
TEL 00 9302 1903	

	ADDRESS	DRAWN		SCALE	
LOT 273 (#15) OAKOVER ST, EAST FREMANTLE TOWN OF EAST FREMANTLE	MT	FEB 2024	AS NOTED @ A3		
	CHECKED	DATE I	SSUE		
	PROPOSAL	-	-  -		
	PROPOSED PATIO	JOB NO.	DRAWING NO.	REV.	
	PLAN	43489	A02	V1	





- ALL CONSTRUCTION TO CONFORM TO B.C.A AND AUSTRALIAN STANDARDS AND IN ACCORDANCE WITH RELEVANT SERVICES AND AUTHORITY REGULATIONS
- ALL DIMENSIONS ARE TO BE CONFIRMED BY BUILDER ON SITE. REFERENCE TO WRITTEN DIMENSIONS TO BE TAKEN IN PREFERENCE TO SCALED.
- ALL SEWER AND STORMWATER DRAINAGE IS TO BE IN STRICT ACCORDANCE WITH THE REQUIREMENTS OF THE LOCAL COUNCIL.
  SUITABLE SITE AREA DRAINAGE IS TO BE CARRIED OUT BY THE BUILDER TO ENSURE THAT
- STORMWATER DOES NOT POND AGAINST ANY WALLS OF THE DWELLING.
- CONTRACTOR SHALL PROVIDE ALL NECESSARY FLASHINGS, CAPPINGS AND OTHER ITEMS REQUIRED TO MAKE THE ROOF WATERTIGHT
- AND COMPLETE.
  REFER TO ENGINEERS DESIGN, DOCUMENTATION
  AND CALCULATIONS FOR DETAILS ON ALL STRUCTURAL COMPONENTS.
- ALL TIMBER FRAMING SHALL BE IN ACCORDANCE WITH AS 1684.2010 (RESIDENTIAL TIMBER FRAMED CONSTRUCTION)
- ALL ELECTRICAL WORK (INC. WIRINGS & INSTALLATIONS) CARRIED OUT, TO BE IN ACCORDANCE WITH AS 3000.

## SITE NOTES

- BUILDER TO VERIFY THE LOCATION OF ALL SERVICES PRIOR TO CONSTRUCTION DO NOT SCALE DIMENSIONS OFF PLAN.
- FIGURED DIMENSIONS TO BE USED AT ALL TIMES.

#### PLUMBING NOTES

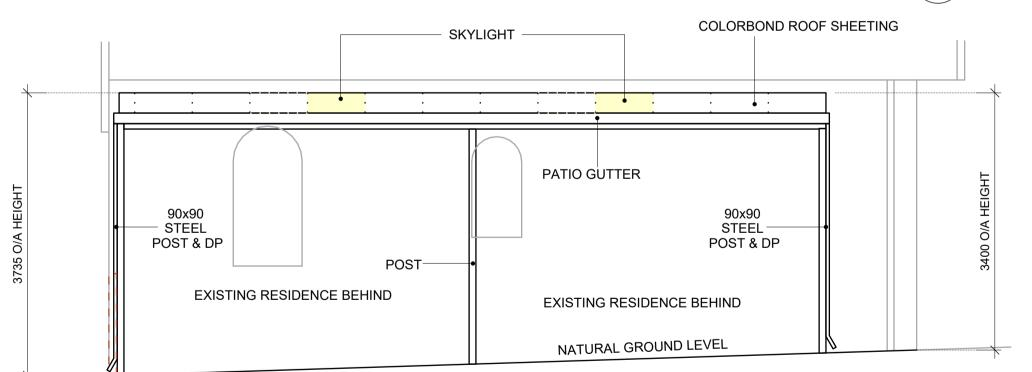
- 11. DISCHARGE ROOF WATER DRAINAGE TO STORMWATER CONNECTION POINT AS PER COUNCIL'S REQUIREMENT.
- ROOFING CONTRACTOR AND PLUMBER TO ENSURE THAT THE NUMBER OF DOWNPIPES SHOWN ON PLAN IS ADEQUATE AND LOCATED IN THE OPTIMUM



## PROPOSED STEEL FRAMED FLAT PATIO

**PATIO ELEVATIONS** 

1:50



ALL CONC FOOTINGS & STRUCTURAL **ELEMENTS TO ENG DESIGN & SPECIFICATIONS**  PROPOSED STEEL FRAMED FLAT PATIO

**PATIO ELEVATIONS** 1:50

GROUND LEVELS SHOWN ARE APPROXIMATE, BUILDER IS TO CHECK ALL LEVELS AND POSITION ONSITE WITH OWNER BEFORE COMMENCING WORK.



ADDRESS	DRAWN	DATE	SCALE	
LOT 273 (#15) OAKOVER ST, EAST FREMANTLE TOWN OF EAST FREMANTLE	MT	FEB 2024	AS NOTED @ A3	
	CHECKED	DATE	ISSUE	
PROPOSAL	-	-	-	
PROPOSED PATIO	JOB NO.	DRAWING NO.		REV.
ELEVATIONS	43489	A03		V1